

SOUTHWEST CORRIDOR LIGHT RAIL PROJECT

Community Advisory Committee February 7, 2019



SWC: Southwest Corridor LRT: Light Rail Transit CAC: Community Advisory Committee SWEDS: Southwest Equitable Development Strategy

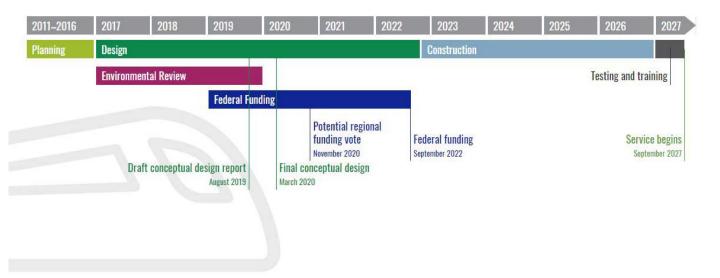


Public comment

- Guests who wish to speak sign up upon arrival
- Guests are also encouraged to provide written comments
- Opportunity for CAC to hear from stakeholders directly



TIMELINE











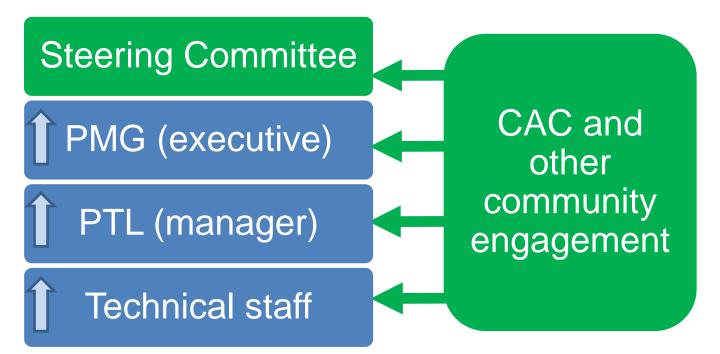








Decision-making





CAC Role

- Sounding board for design options
- Represent broader communities; help facilitate two-way communication
- Work together in good faith toward the best possible light rail project for the region



CAC Role

- Speak your mind and share the air
- Come prepared
- Disclose conflicts of interest



Project Development



2019-2020

- Respond to issues in DEIS;
 define mitigation in FEIS
- Refine project scope, cost
- Secure 30% of local funding
- Advance design to 30%



Engineering



2021-2022

- Refine designs
- Secure all local funding
- Advance design to 100%
- Begin property acquisition, early construction



Construction, startup



2023-2027

- Full Funding Grant Agreement (FFGA) from Federal Transit Administration (FTA)
 - Construction and mitigation
- Testing and training



Finance

- ✓ Regional funds for project development
- Partner contributions
- Regional transportation funding measure: November 2020

 Federal Transit Administration (FTA) New Starts grant program



SW Equitable Development Strategy (SWEDS)





 Ensure opportunities for all current and future SW Corridor residents

- Housing
- Workforce development
- Business stabilization
- Collaboration with public, private, and non-profit partners
- Pilot programs
- Identify pre-light rail investments

Near-term design topics

Feb	Mar	Apr	May	June	
Crossroa route	ds				
Bonita to Bridgepo route	rt				
Marquam Hill Connector type					
	Park & F	& Rides			
		Station a	reas		



Design Team: SWTP

SW Transit Partners:

AECOM, David Evans & Associates, Parametrix

Akana*

- Barsum Consulting* Brightside Engagement* CH2M
- DKS Associates Donaldson Enterprises*
- Elcon Associates*
- Epic Land Solution, Inc* Faithful+Gould

Global Signals Group

Global Transportation Engineering* IML Services* LTK Engineering Services Life Simplified* Maintenance Design Group/HDR* Ott-Sakai & Associates* Shannon and Wilson Triunity Engineering & Management*

* DBE, MBE, and/or WBE



Design Team: UDIG

Urban Design Integration Group: ZGF, VIA, Mayer-Reed

2. Ink studio* ALTA Planning & Design **Architectural Applications Carleton Hart** Cascadia Partners** Consult: Ron Stewart** DAO Architecture* **Donaldson Enterprises*** **ECONorthwest** Fehr & Peers

Greenworks Holst Architects* Larco/Knudsen** Merryman Barnes Arch* Marianne Zarkin LA* NNA LA* Pacific Habitat Winterbrook Planning** DBE, MBE, and/or WBE ** FSB

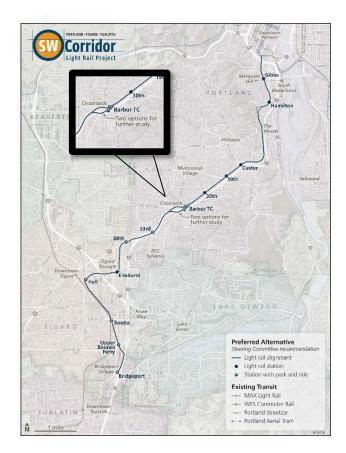






LPA

- Steering Committee directed more study of Refinement 2 and Alternative B2 prior to the FEIS
- CAC also recommended a third idea





Community Engagement

- Letter to 60 property owners
- Three meetings attended by 190 people
- 125 comments by email







October options



Alternative B2



Refinement 2

from Steering Committee

from Steering Committee



Smith

from neighbor suggestion and CAC



Smith Modified developed by staff



Collins

developed by staff



December options



Alternative B2

B2 – station near pedestrian bridgeB2 – station near Barbur*

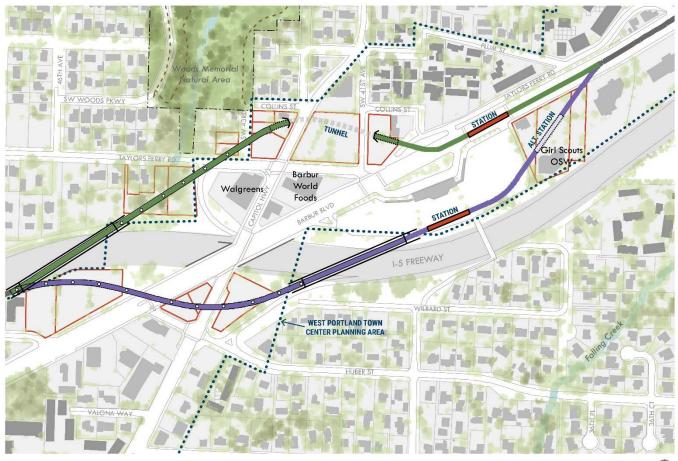


Collins

Collins – station on Collins Collins – station on Collins w/buses* Collins – station on Barbur*

* New variations

B2 / Collins Comparison



Crossroads Area - Alignment Options Composite

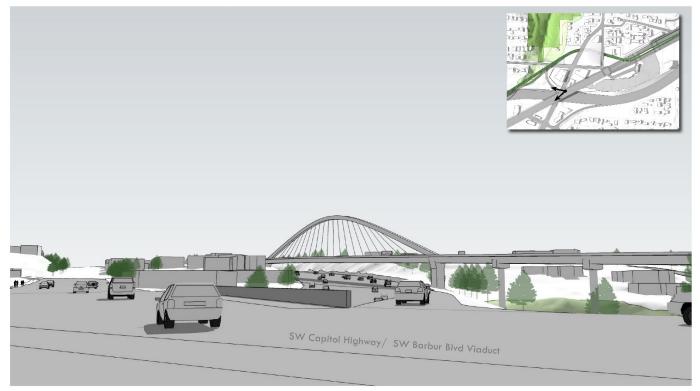
(



Collins

DRAFT 3D VIEWS - SEGMENT B - CROSSROADS

Collins Alignment - View to E from SW Capitol Highway Viaduct

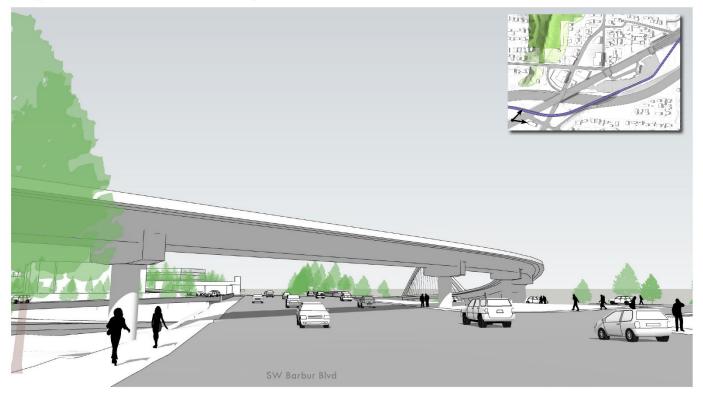




B2

DRAFT 3D VIEWS - SEGMENT B - CROSSROADS

B2 Alignment - View to NE from Barbur Blvd towards 15/ Viaduct





What we heard

Route preference

- Support for B2
- Concerns about Collins: impacts to Woods Creek, park, businesses and homes

Crossroads area

- Concern about traffic congestion
- Desire for safe, comfortable walking and biking; easy access between MAX, bus, Park & Ride



New information

- No significant cost difference between Collins and B2
 - Support column for lower-cost I-5 bridge would trigger additional impacts
- Complexity of utility conflicts via Collins

Bonita to Bridgeport



Locally Preferred Alternative (LPA) route between Bonita and Bridgeport

- Draft Environmental Impact Statement (DEIS) identified significant traffic issues at Upper Boones Ferry Rd at-grade crossing
- DEIS received hundreds of comments advocating against Village Inn displacement at Bridgeport station





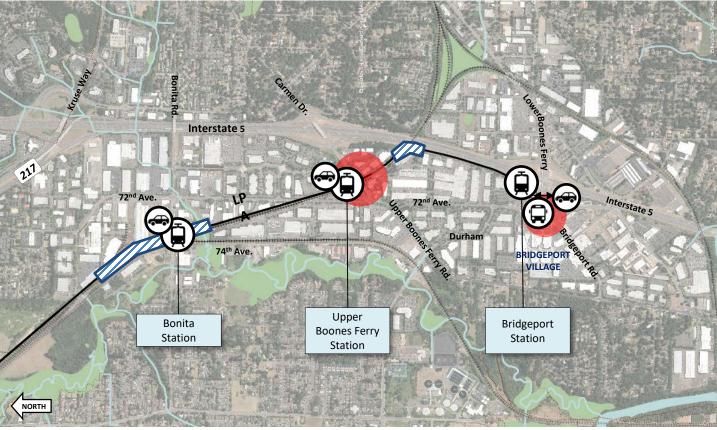
Community Engagement

- Letter to 70 property owners
- Meeting attended by 60 people

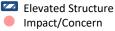




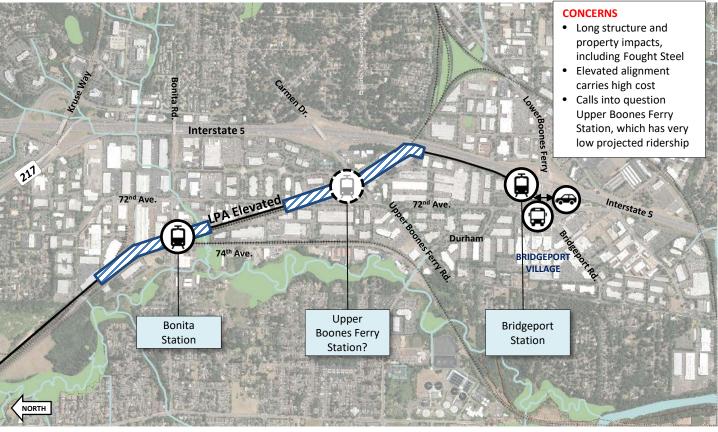
Locally Preferred Alternative (LPA) selected by Steering Committee







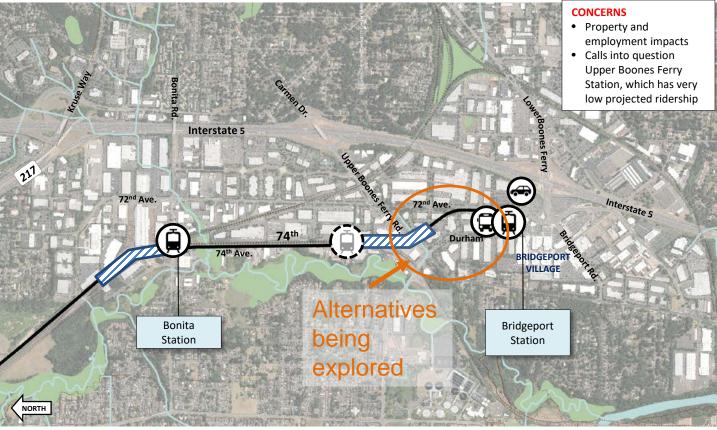
2019 Design Exploration: LPA Elevated Route





Elevated Structure

2019 Design Exploration: 74th Ave Route





Elevated Structure

What we heard

- Concerns from potentially impacted property owners
- Concerns about pedestrian access, safety
- Preference to avoid at-grade crossings; concerns about traffic
- Preference for consolidated station, bus hub, Park & Ride





	Community Advisory Committee	Steering Community Meetings	
CAC	Steering	Marquam	Bonita to
March 7	Committee	Hill	Bridgeport
6 p.m.	Feb 11	Connector	Feb 21
Girl Scouts	9 a.m.	Feb 13	6 p.m.
	1900 Bldg	4 p.m.	Tigard
		OHSU	Library

