

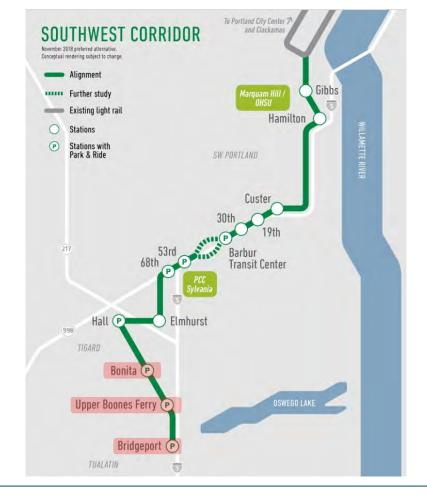
# SOUTHWEST CORRIDOR LIGHT RAIL PROJECT

# Bonita to Bridgeport Route Evaluation February 21, 2019

### **Agenda**

- Presentation
  - What is SW Corridor Light Rail?
  - Bonita to Bridgeport route options
  - Decision process
- Station characteristics








### **Project Benefits**

- 30-minute congestion-proof trip from Bridgeport to Portland
- Serves a two-way commute
- Jobs in Tigard, Tualatin
- Park & Ride and bus connections at Bridgeport station





### **Project Benefits**

43,000 rides on the line on an average weekday in 2035





1 in 5 commuters on MAX going southbound from downtown during 2035 PM rush hour



#### **Partners**















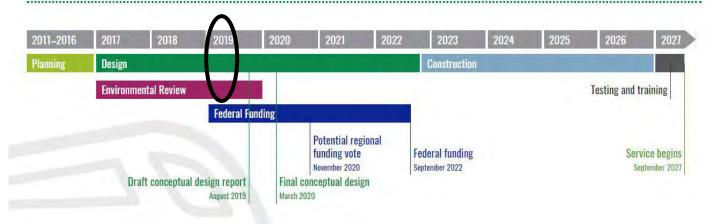


# **Decision-making**

Steering Committee CAC and PMG (executive) other community PTL (manager) engagement Technical staff



#### TIMELINE





## **Bonita to Bridgeport**



**Early 2019** 

- Exploring options; no decisions have been made
- More public meetings, data for comparing options
- Route decision this spring; current target May
- (Ongoing design work continues for years)



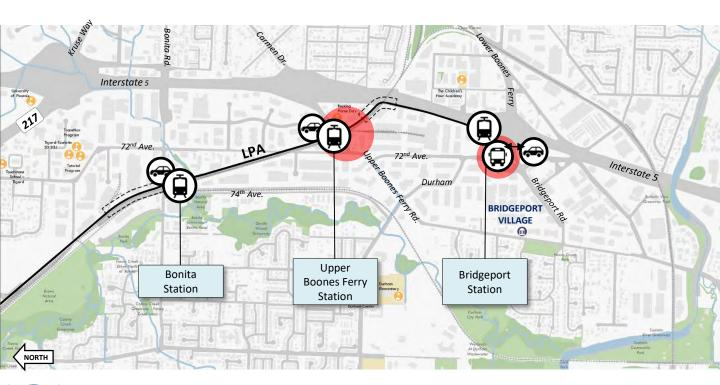
# Locally Preferred Alternative (LPA) route between Bonita and Bridgeport

- Draft Environmental Impact Statement (DEIS) identified significant traffic issues at Upper Boones Ferry Rd at-grade crossing
- DEIS received hundreds of comments advocating against Village Inn displacement at Bridgeport station





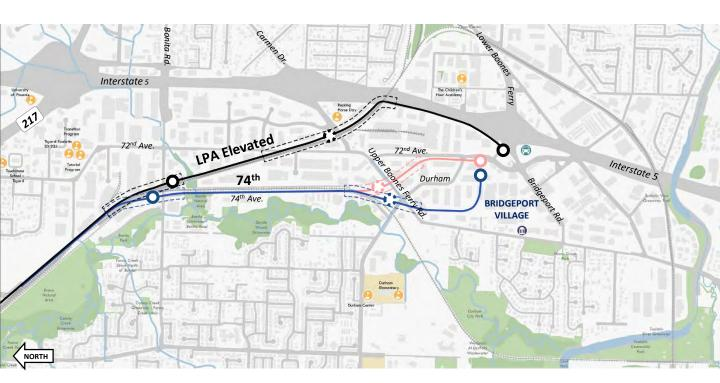
### **LPA** route



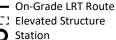


On-Grade LRT RouteElevated StructureImpact/Concern

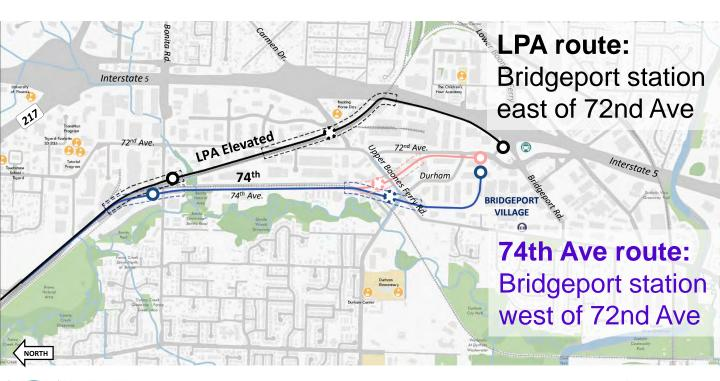
## **Exploration of Options**



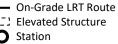




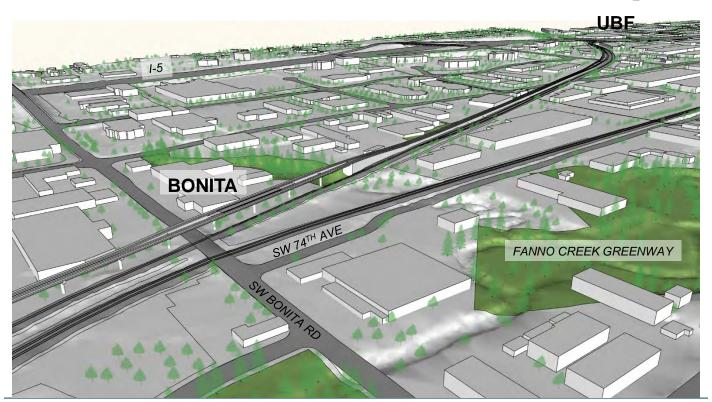
## **Exploration of Options**







### **Elevated LPA route concept**





### **LPA** route: Bonita





# LPA route: Upper Boones ELEVATED **UBF** STATION AREA



### LPA route: precedents



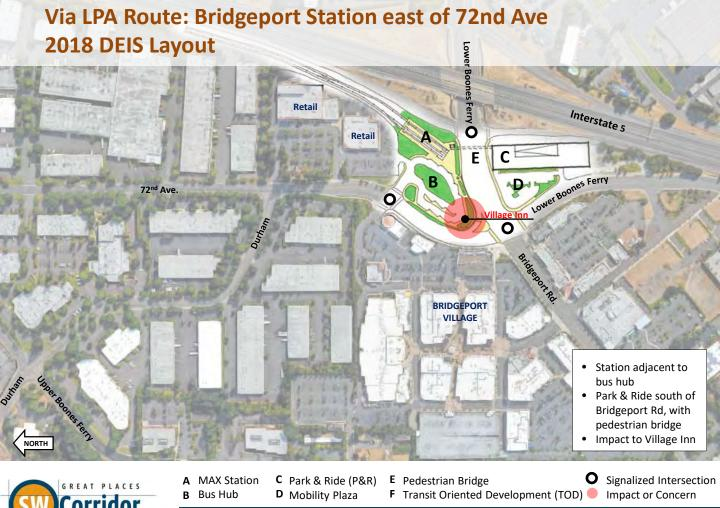


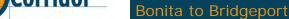


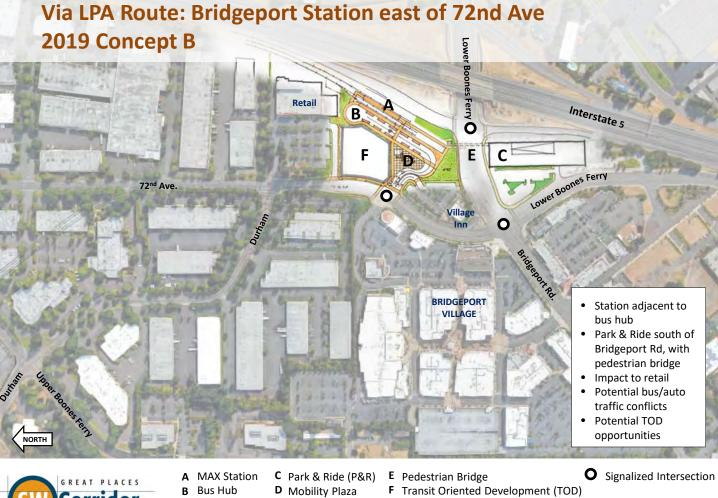
**Slipping into the Existing Context** 



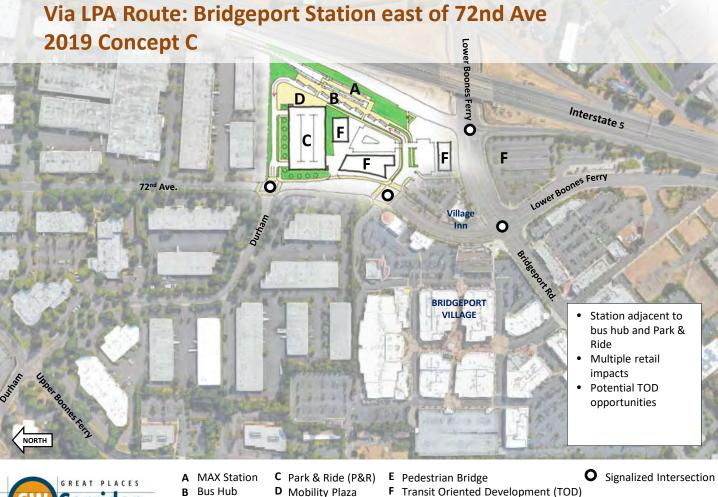








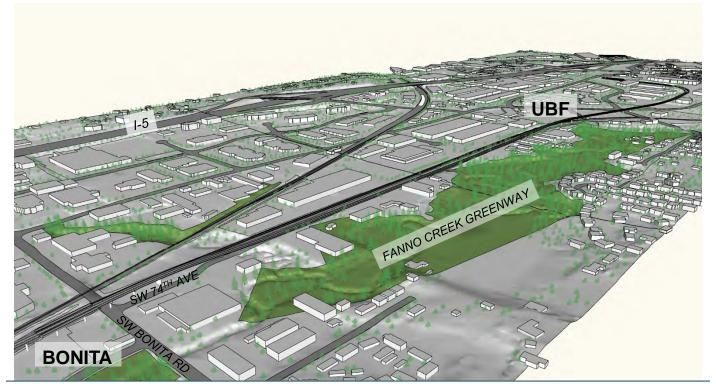






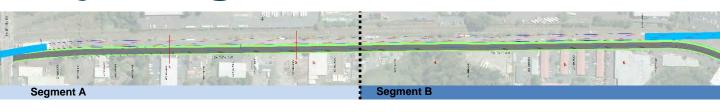
**D** Mobility Plaza

## 74th Ave route concept



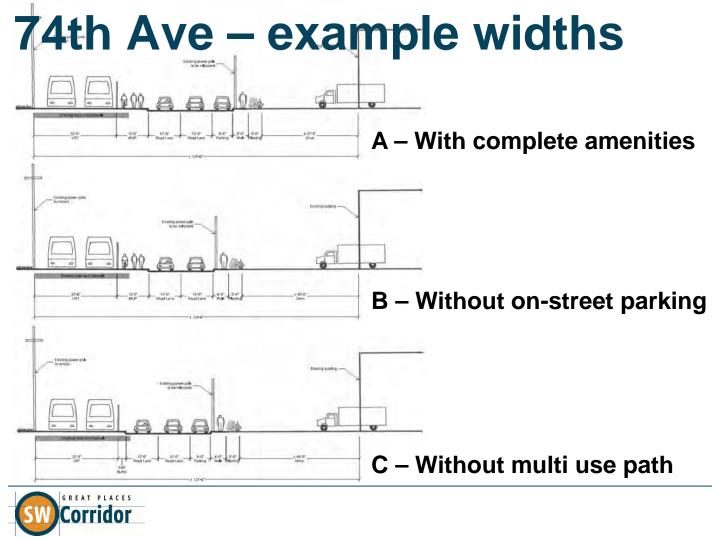


## **Adjusting 74th Ave**









### 74th Ave route: Bonita





### 74th Ave route: Upper Boones






### 74th Ave route: precedents











#### 74th Avenue Route: Bridgeport Station West of 72nd Ave 2019 Concept E Retail Interstate 5 Retail Lower Boones Ferry 72<sup>nd</sup> Ave. 0 0 Office/ 0 Flex Office/Flex BRIDGEPORT VILLAGE Station west of 72<sup>nd</sup> Bus hub, Park & Ride, and Quick Drop east of 72<sup>nd</sup> Pedestrian crossing improvements • Some impacts to Office/Flex Space

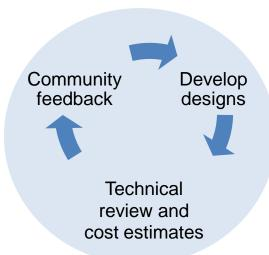


- A MAX Station
- **B** Bus Hub
- C Park & Ride (P&R)
- **D** Mobility Plaza
- E Pedestrian Bridge
- **F** Transit Oriented Development (TOD)



Signalized Intersection

### **Bonita to Bridgeport**



**Early 2019** 

- Exploring options; no decisions have been made
- More public meetings, data for comparing options
- Route decision this spring; current target May
- (Ongoing design work continues for years)



# Data for comparing options

	LPA Elevated	74th Ave	Refinements TBD?
Light rail travel time			
Traffic impacts			
Construction costs			
Displacements (businesses, employees)			
Natural resource impacts			
Walksheds			
Opportunities			



### **Next steps**



Technical review and cost estimates

**Early 2019** 

- Data for comparing options
- Next meeting: trimet.org/swcorridor

Station characteristics



### Station characteristics

Commuter or Community















### **Precedents: Commuter**



Seattle Sound Transit - Tukwila Station



**Sunset Transit Center** 



**Precedents: Community** 











# Place-making and People







